

Remember to print from page 2 to avoid wasting paper and ink. If you do find me, then visit **twinkl.co.uk** to find out why **millions of educators** worldwide love twinkl.

#### A brief word about copyright...

By downloading this resource, you agree to the following:

You may use this resource for personal and/or classroom use only.



In order to support us, we ask that you always acknowledge www.twinkl.co.uk as the source of the resource. If you love these resources, why not let others know about Twinkl?



You must not reproduce or share this resource with others in any form. They are more than welcome to download the resource directly from us.

You must not host or in any other way share our resources directly with others, without our prior written permission.


We also ask that this product is not used for commercial purposes and also that you do not alter the digital versions of our products in any way.

## Thank you for downloading!

**Twinkl Educational Publishing.** Your first choice for easy to use, trusted and high quality teaching materials for educators and parents worldwide - professionally crafted materials with a personal touch.



# **My Travel Brochure**



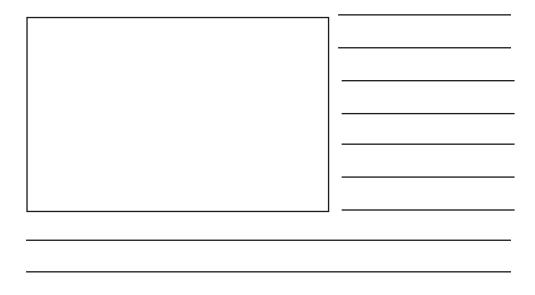
### Continent:

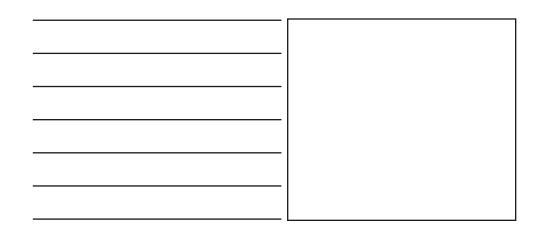
Use this booklet to design and create your own travel brochure all about one of the seven continents of the world!

Imagine you trying to get people to visit your continent, tell them as many interesting facts as you can and draw maps, flags and pictures to help them find out more.

Use atlases, maps, the Internet and books to help create your continent travel brochure!

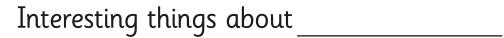






## All about\_\_\_\_\_

This is what the continent looks like.



A country on this continent is: (This is the flag of that country.) Population: Capital City: \_\_\_\_\_ Other main cities:

Main rivers, mountains or lakes: